Brenda Taplin

Subject: FW: RVR Inquiry

Attachments: Annex A to Obj 729.odt

From: Nicholas Moor > Sent: 27 July 2021 13:34

To: Brenda Taplin < Brenda. Taplin@gateleyhamer.com>

Subject: RVR Inquiry

Good Afternoon Brenda,

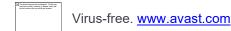
Please find the attached Annex A to OBJ/729 that I presented to the Inquiry this morning.

The Inspector asked that I measure the height of the pavilion which I have done, the height from ground level to the base of the steel framed door is 126cm.

I believe that the Inspector will be starting his tour of the railway from the car park next to the Cricket Ground tomorrow afternoon at 1300hrs. If it would be useful for him to have access to the ground, the pavilion and survey the three culverts under the Clappers please let me know and I can be there to unlock for him.

Many Thanks and Stay Well Yours Aye Nick

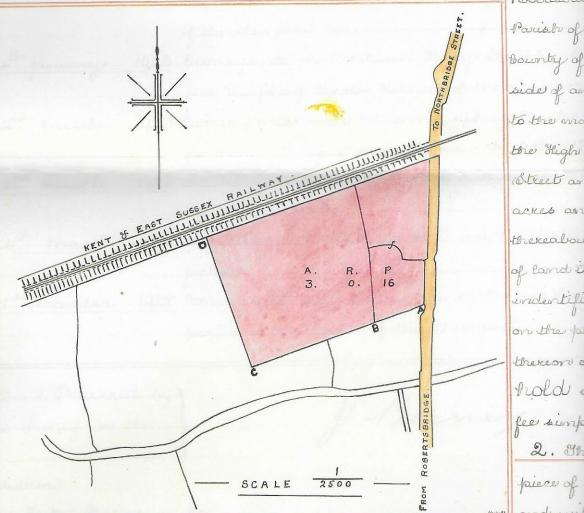
Nicholas WF Moor for and on behalf of Robertsbridge Cricket Club





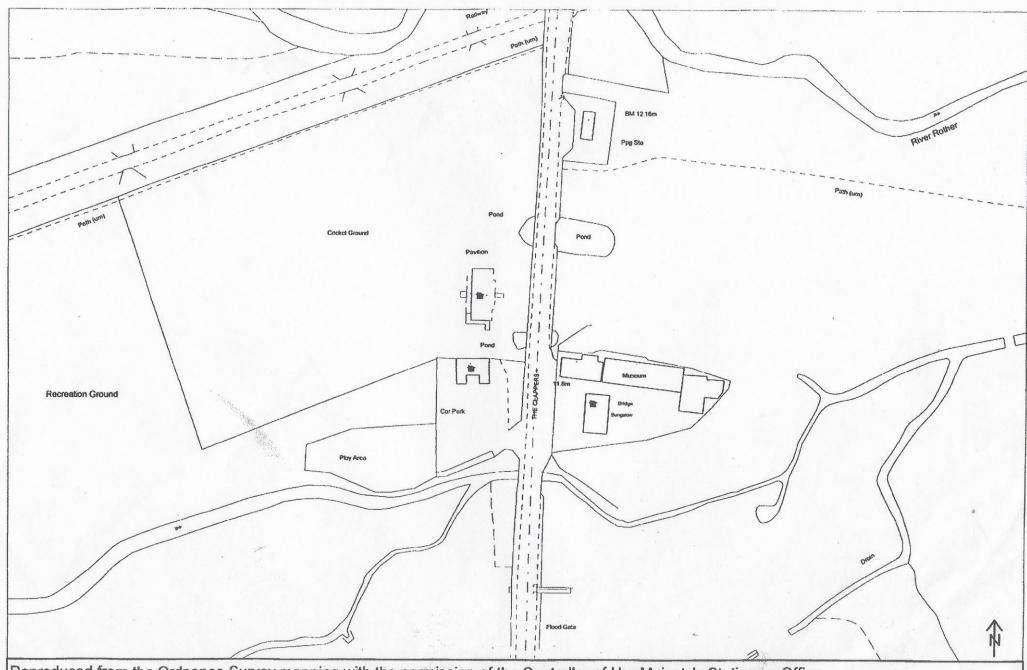
in the bounty of Suspec Farmer and battle Dealer (neceinafter cal the one part and Bruce Lyttelton Richmond of Browns Rd Country of Suspece Esquire (hereinafter called the Purchaser) of the Bifeteus the Vendow is seized for an estate of inheritance absolute in possession free from incumbrances of the property he abbured and has agreed to sell the same for a like estate to the of Street brundred and ten pounds (1000 this Deed witne

1. In pursuance of the said agreement and in consideration Three trundred and ten pounds paid by the Ruchaser receipt whereof the Vendor hereby acknowledges) the Vendor as to conveys unto the Purchaser Fill that piece or parcel of land



Porist of bounty of side of a to the mo the High Street as acket an thereabou of land i indentifi on the p thereon c trold . fee simp 2. Ih

focusons in whom the same shall for the time exing be rested but in eable under this consenant after he has parted with all interest in trexeby covenants with the vendor as follows (1) Within two mon at his own expense and in a proper and workmanlike manner to for ever thereafter at the like expense maintain and keep in repair Coundary fence against horses wheep and cattle along the South sid parcel of land between the paints marked A and B on the sa



Reproduced from the Ordnance Survey mapping with the permission of the Controller of Her Majesty's Stationery Office. (Crown Copyright). Unauthorised reproduction infringes Crown copyright and may lead to prosecution or civil proceedings. Rother District Council Licence No 100018643. No further copies may be made.