Twickenham Riverside Design & Access Statement





Approval Record

The initials below certify that this document has been approved:

Date	Revision	Approved By
26.07.2021	C01	СВ
10.08.2021	C02	СВ
24.08.2021	C03	СВ

Amendment Record

A record of contextual additions or omissions is given below:

Reference	Context	Revision	Date
M160	Planning Issue	C01	26.07.2021
M161	Reissue of DAS to address planning officers' comments	C02	10.08.2021
M165	Inclusion of B&W elevations - no change to design	C03	24.08.2021

Design Team

Applicant London Borough of Richmond upon Thames

Project Manager Arcadis

Architect Hopkins Architects

Landscape Architect LDA Design

Structural Engineer Webb Yates Engineers

Mechanical & Electrical Engineer Skelly & Couch

Transport Consultant WSP

Quantity Surveyor Arcadis

Planning Consultant Savills

Townscape & Heritage Consultant Iceni Projects

Sustainability Consultant Method Consulting

Accessibility Consultant Lord Consultants

Fire Consultant FDS Consult UK

Ecology Consultant BSG Ecology

Arboricultural Consultant Thomson Environmental Consultants

Daylight & Sunlight Consultant GIA Chartered Surveyors

Acoustic Consultant TetraTech

Alr Quality Consultant Entran

Land Contamination Consultant Geosphere Environmental

Archaeological Consultant AOC Archaeology Group

Viability Consultant Lambert Smith Hampton

Principal Designer Nick Perry Associates

BIM Consultant BIM Technologies

Contents

Design Strategies Open Space

Design & Access Statement

1 Executive Summary Purpose of the Report Strategic Rationale	page 5	8 Water Lane Building page 115 Floor Plans Historic analysis The brief		14 Schedule of Accommodation page Residential Areas Commercial Areas GIA Diagrams	
2 The Site Location Opportunities Constraints Local Character Area and Influences Activity and Use Existing Movements	page 9	Existing character Gable ends The building in context Building height Building positioning Facade development Elevations		15 Transport Overview Refuse Collection Fire Tender Access Deliveries	page 223
Existing Parking River Access Flooding Existing Trees		9 Wharf Lane Building Floor Plans Facade development	page 145	Servicing Eel Pie Island Car Parking Cycle Parking	
Relationship to Local Conservation Areas Policy History		The ground plane Riverside views Elevations Site sections		16 Conclusions	page 239
3 The Competition	page 29	View from Eel Pie Bridge		Appendices:	
Background to the Competition The Brief Competition Winning Proposal		10 Riverside Activity Area Activating the Waterfront	page 169	(A) Public Consultation Boards (B) Public Consultation Feedback	page 243 page 253
		Boathouse proposal		(C) Architectural Drawings	page 273
4 Stakeholder Engagement Overview Site Interests Key Stakeholder Engagement	page 35	11 Structures, Services and Sustainability Mechanical Services Electrical Services Sustainability Structures	page 175	(D) Landscape Drawings	page 311
5 Design Development Satisfying EA requirements Massing Changes	page 43	12 Residential Layouts	page 181		
Current Plan Comparison with Competition Winning Proposal		Flat tenure Flat types Flats in Water Lane Building Flats in Wharf Lane Building			
6 Masterplan Overview Ground Floor Plan	page 55	Single vs Dual Aspect Private Amenity Space			
7 Landscaping Context Principles	page 55	13 Inclusive Design Introduction Access and inclusive design strategy Access provisions: Public Realm	page 195		

Step-free Access

Conclusion

Access provisions: Buildings Wheelchair Accessible Units

Executive SummaryPurpose of the Report

This Design & Access Statement has been prepared by Hopkins Architects on behalf of London Borough of Richmond upon Thames in support of a Planning Application for the redevelopment of Twickenham Riverside.

This statement describes the proposals; explains the design approach and the access arrangements; and demonstrates how, from a design perspective, the scheme complies with planning policy.

The proposed scheme includes the demolition of existing buildings and structures and redevelopment of the site comprising residential (Use Class C3), ground floor commercial/retail/cafe (Use Class E), and public house (Sui Generis), boathouse locker storage, floating pontoon and floating ecosystems with associated landscaping, restoration of Diamond Jubilee Gardens and other relevant works.



View down the river of the Wharf Lane Building

Executive Summary

Twickenham Riverside Vision

Twickenham Riverside is a key to the regeneration of the wider town centre. The vision is to create a new heart for Twickenham and reconnect the town to the river.

The Council has identified the following core objectives:

- To deliver a compelling contribution to the architectural heritage of Twickenham
- To strengthen the **green character** of Richmond upon Thames by enhancing the **public realm** through careful design
- To create an **exciting destination** for residents and visitors that champions the river and builds upon **Twickenham's identity**
- To provide a creative solution and riverfront experience which prioritises people over cars
- To deliver affordable housing for those who need it
- To achieve the objectives of the Twickenham Area Action Plan

Through careful integration of building, landscape and riverfront experience, the team seeks to create a new flourishing centre for the local area, where people can enjoy the full beauty and utility of the riverside, improving the physical, social, and psychological links between the river and the town.

A fully mixed-use development of shops, offices, workspaces, and social spaces together with a newly invigorated Diamond Jubilee Gardens, whilst respecting the needs of Eel Pie Island, will create a location where people can work, live, play, enjoy and thrive. The upper levels of the two main buildings will consist of apartments ranging from studios to 3-bedroom flats, with 50% of them being affordable. The residential has been designed to optimise daylight, natural ventilation, and river views.

The revitalised gardens, kept elevated above the flood plain, provide new play space for old and young, with open views across the river. This space naturally extends into the riverside promenade, free of cars with ample opportunity to get close to the water. A new cafe in the Gardens, overlooking the play area, and a new pub / restaurant at the end of the square will create excellent destination points for residents and visitors.



Retail



Cafe



Pub / restaurant



Office / retail



Site plan with Ground Floor commercial uses

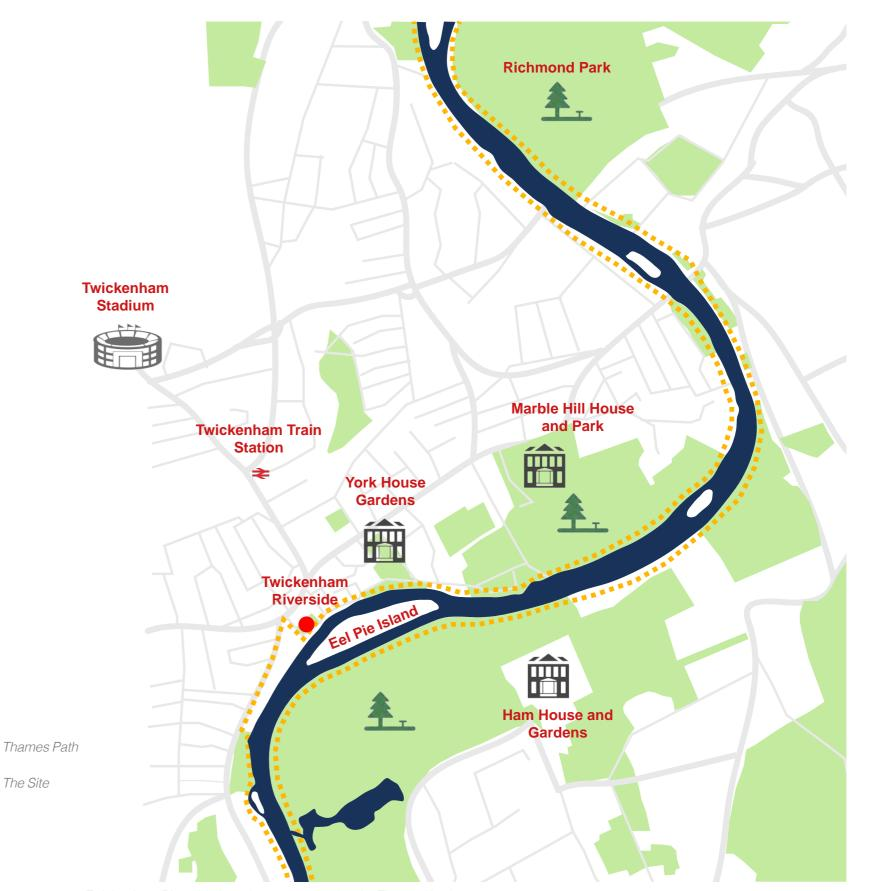
The Site Location

Twickenham is a historic riverside town with a commercial centre. The proximity of Richmond and Kingston means that Twickenham faces significant competition, but it nevertheless fulfils a range of local needs as well of those of visitors and the substantial workforce in the town.

The town is renowned as the home of English rugby, and the area's pubs and restaurants are particularly popular on match days. Twickenham's cultural heritage includes the recently restored home of the artist JMW Turner (the only surviving building he designed himself); Henrietta Howard's house and gardens at Marble Hill, Horace Walpole's Gothic revival Strawberry Hill House; York House with its extensive public gardens and the remaining sections of Alexander Pope's villa (adjacent to the site). St Mary's University is also located just outside Twickenham in Strawberry Hill, with a student population of around 5,500. Twickenham is bordered to the south by the River Thames.

The Thames Path passes through the site, and when walking or cycling along this mostly car free route from Richmond Bridge to the development site, a visitor can take in Marble Hill House and Gardens, York House and Orleans House Gallery, and enjoy fine views across the river to Petersham Meadows, Ham House, and Eel Pie Island opposite the site itself.

Located in the heart of Twickenham, the site is bounded by King Street and the back of the King Street Parade to the north, Water Lane to the east, the river to the south and Wharf lane to the west. The site is comprised of commercial properties on King Street (1, 1A, 1B, 1C) and private car park to the rear and land to the south and west that was part of the former Twickenham Lido. This includes the Diamond Jubilee Gardens, part of the former lido site, that are open to the public and are managed by the Twickenham Riverside Trust.

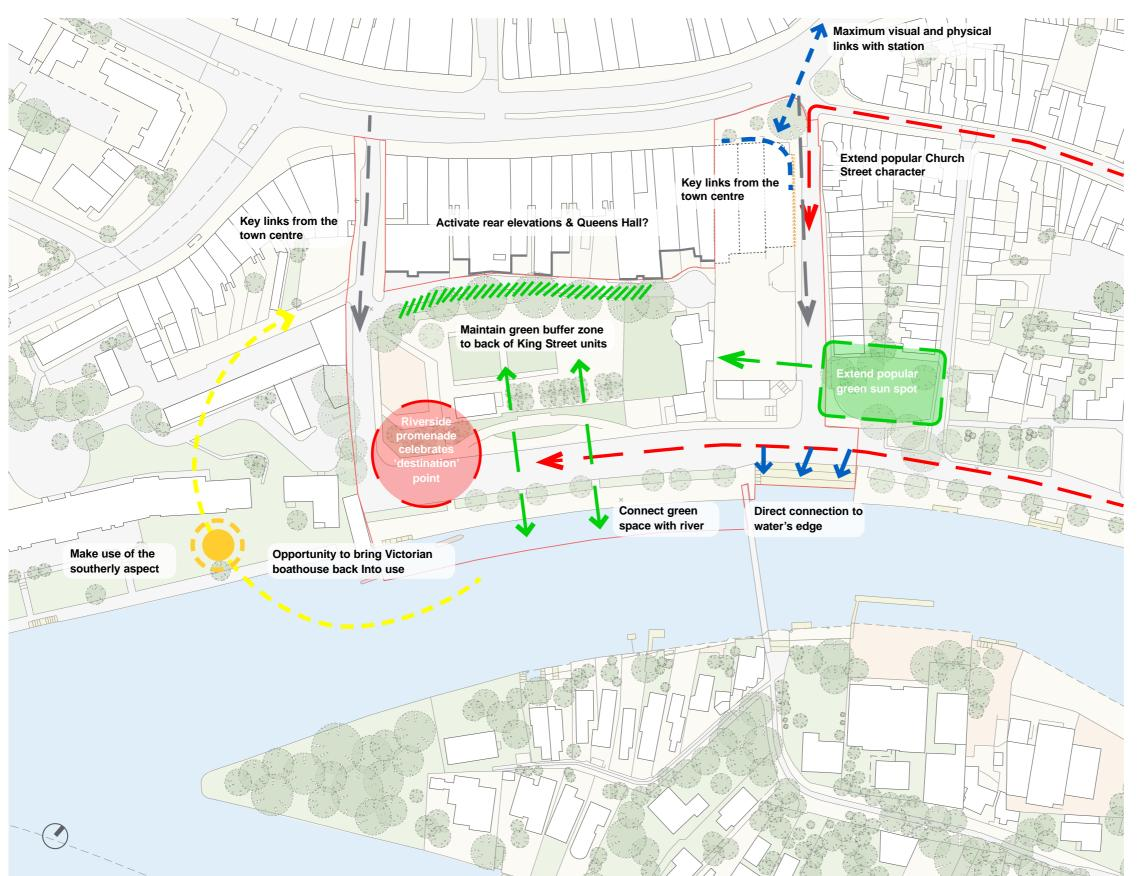


Twickenham Riverside is a place connected to the Thames' heritage

The Site



The Site Opportunities





Popular green spot to east of Water Lane during High Tide Festival, 22nd June 2019

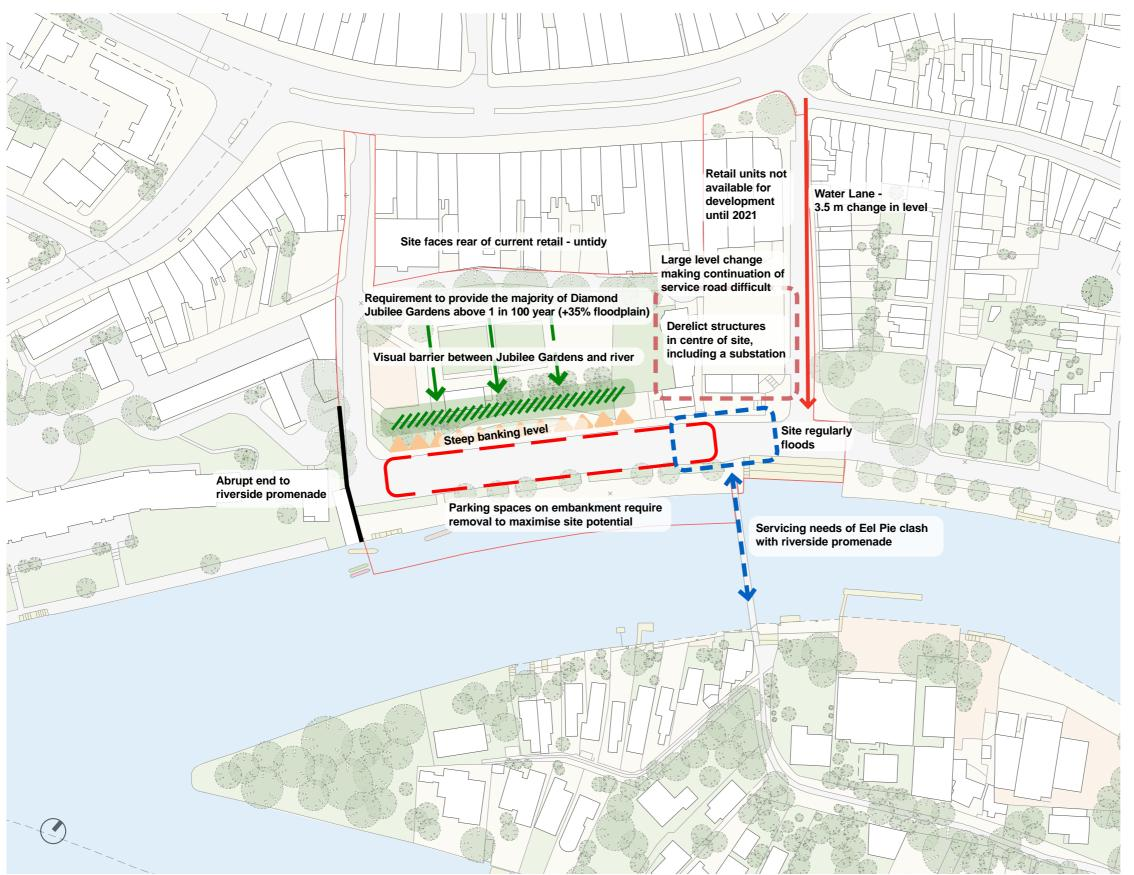


Slipway and adjacent steps providing a direct connection to the water's edge



The Riverside Promenade

The Site Constraints





Derelict structures in the centre of site, formerly part of the old Lido

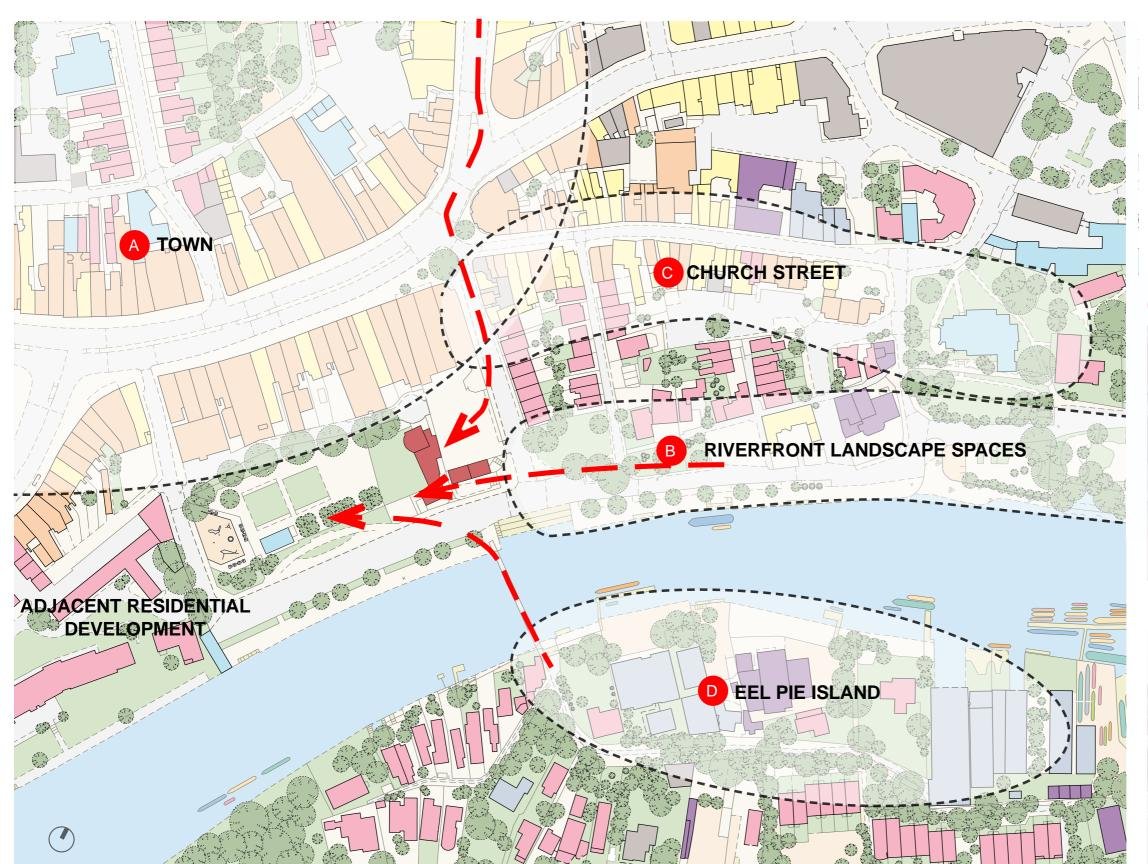


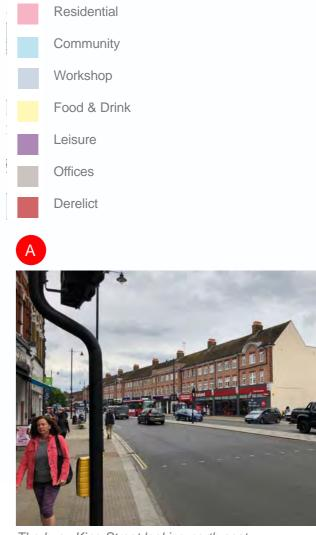
Untidy backs of King Street units facing onto service road to the north of the current gardens



Vegetation creates visual barriers between gardens and river

The Site
Local Character Areas and Influences





Retail

The busy King Street looking north east



View looking south with the King Street units included as part of the site on the LHS

The Site Local Character Areas and Influences





The Naked Ladies sculptures at York House Gardens



One of the green pockets connecting York House Gardens to the riverside



Champions Wharf play beach to the east of the site



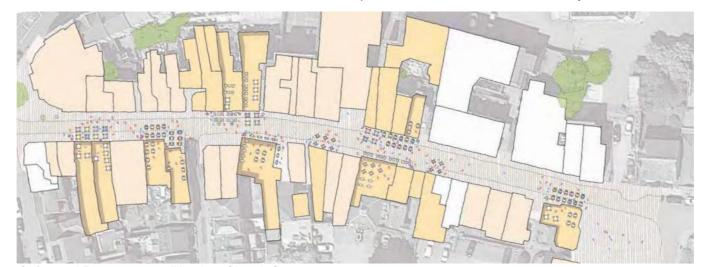
Market stalls supplemented by dining



Al Fresco dining on Church Street during summer months



High Tide Festival is just one such festival taking place on Church Street for Community events



Cafes and Restaurants spilling into Church Street





Twickenham Rowing Club located on the north of the island. Richmond Yacht Club is also located on the island



There are a number of businesses including boatyards, tech startups and creative industries



Eel Pie Island's art sale during High Tide Festival