Twickenham Riverside IMPACT ON NEIGHBOURING PROPERTIES REPORT





July 2021



DAYLIGHT & SUNLIGHT

IMPACT ON NEIGHBOURING PROPERTIES REPORT

Twickenham Riverside

London Borough Richmond upon Thames

15 March 2021 GIA No: **17085** Fee Quote: **FP01Rev01**



PROJECT DATA: Client Architect Project Title Project Number	London Borough Richmond upon Thames Hopkins Architects Twickenham Riverside 17085	
REPORT DATA:		
Report Title	Impact on Neighbouring Properties	
GIA Department	Daylight & Sunlight	
Dated	15 March 2021	
Fee Quote	FP01 Rev01	
Prepared by	MM	
Checked by	MM	
Туре	Final	
Revisions	No: Date: Notes:	Signed:

SOURCES OF INFORMATION:

Information Received	IR-06/ IR-07/ IR-10
Release Number	Rel_01
Issue Number	01
Site Photos	GIA / Google
3D models	GIA surveys
OS Data	FIND Maps

DISCLAIMER:

This report has been prepared for London Borough Richmond upon Thames by GIA as their appointed Daylight & Sunlight consultants. It is accurate as at the time of publication and based upon the information we have been provided with as set out in the report. It does not take into account changes that have taken place since the report was written nor does it take into account private information on internal layouts and room uses of adjoining properties unless this information is publicly available.



© Crown copyright and database rights 2018. OS 100047514

CONTENTS

USER TIP: Click any heading to go directly to that content.

1	EXECUTIVE SUMMARY	2
2	THE SITE	
З	POLICY & THE WIDER CONTEXT	
4	BRE GUIDELINES & CONTEXT METHODOLOGY	
5	DAYLIGHT & SUNLIGHT IMPACTS TO NEIGHBOURING PROPERTIES	
6	CONCLUSIONS	

APPENDICES (BOUND SEPARATELY)

APPENDIX 01 ASSUMPTIONS

APPENDIX 02 PRINCIPLES OF DAYLIGHT, SUNLIGHT & OVERSHADOWING

APPENDIX 03 DRAWINGS

APPENDIX 04 **RESULTS OF BRE COMPLIANT PROPERTIES** A: VSC, NSL & APSH B: NSL CONTOURS

USER TIP: Return to the contents list from any page by clicking on the GIA logo.



1 EXECUTIVE SUMMARY

GIA have assessed the proposed Hopkins Architects scheme "proposed development" for the Twickenham Riverside site to understand the potential changes in light to the relevant surrounding properties.

- 11 GIA have been instructed by London Borough Richmond upon Thames to provide daylight and sunlight advice in relation to the Twickenham Riverside development in Twickenham.
- 1.2 GIA have undertaken a technical daylight and sunlight assessment of the architect's scheme at Twickenham Riverside"the site" to understand the potential effect of the development on the daylight and sunlight amenity of the relevant neighbouring properties.
- 1.3 The requirement in London boroughs for significantly more living and working spaces necessitates higher density development. The Site is located within the London Borough of Richmond upon Thames.
- 1.4 The daylight and sunlight analysis has been considered by reference to the criteria and methodology within the Building Research Establishment Guidelines (2011), which when published, recognised that it should not form a mandatory set of criteria, rather it should be used to help and inform design.
- 15 Upon successful completion of the proposed scheme 23 of the 29 properties (c.80%) properties will meet the national numerical values identified in paragraphs 2.2.21 and 3.2.11 of the BRE handbook for daylight and sunlight.



Figure 01: Illustration of the proposed Twickenham Riverside development designed by Hopkins Architects



2 THE SITE

GIA have been instructed to review and advise on the daylight and sunlight impacts associated with the implementation of the proposed development at Twickenham Riverside.

THE SITE

- 2.1 The Site is located in the London Borough of Richmond upon Thames.
- 2.2 Figure 02 below illustrates the Site. Further drawings are enclosed at Appendix 03 of this report.



Figure 02: 3D model of the site and Existing Property

PROPOSED DEVELOPMENT

2.3 GIA's understanding of the Proposed Development is illustrated in Figure 03 and further drawings are enclosed at Appendix 03.





3 POLICY & THE WIDER CONTEXT

- 3.1 Below we have detailed sections from the following documents as they are, in our opinion, the most pertinent in relation to daylight and sunlight matters and how we have approached the effects of the Proposed Development on the relevant neighbouring properties:
 - National Planning Policy Framework (NPPF) (Feb 2019) (Ministry of Housing Communities and Local Government (MHCLG));
 - National Planning Practice Guidance (NPPG) (updated October 2019) (MHCLG);
 - The London Plan (March 2021) (Greater London Authority);
 - The London Plan Housing SPG (March 2016, updated 2017) (Greater London Authority); and
 - London Borough of Richmond upon Thames Local Plan (as adopted by Council 3 July 2018).

NATIONAL PLANNING POLICY FRAMEWORK (JUNE 2019)

3.2 The NPPF (Feb 2019) states that local planning authorities should refuse applications which they consider fail to make efficient use of land. The discussion in relation to daylight and sunlight highlights the Government's recognition that increased flexibility is required in response to the requirement for higher density development.

> "When considering applications for housing, authorities should take a flexible approach in applying policies or guidance relating to daylight and sunlight, where they would otherwise inhibit making efficient use of a site (as long as the resulting scheme would provide acceptable living standards)"

NATIONAL PLANNING PRACTICE GUIDANCE (UPDATED JULY 2019)

- 3.3 In light of the update to the Government's Planning Practice Guidance, we have considered the relevant paragraphs on daylight and sunlight.
- 3.4 Paragraph 6 of the NPPG (Ref ID: 66-006-20190722) acknowledges that new development may cause an impact on daylight and sunlight levels enjoyed by neighbouring occupiers. It requires local authorities to assess whether the impact to neighbouring occupiers would be "unreasonable".

THE LONDON PLAN (MARCH 2021)

- 3.5 The London Plan was published in March 2021 and sets out the integrated economic, environmental, transport and social framework for the development of London over the next 20-25 years.
- 3.6 Part D of Policy D6 (Housing Quality and Standards) states that the design of development "should provide sufficient daylight and sunlight to new and surrounding housing that is appropriate for its context, whilst avoiding overheating, minimising overshadowing and maximising the usability of outside amenity space."
- 3.7 It is clear that the GLA's focus is on sufficient or retained daylight and sunlight to neighbouring properties and highlights that context will be a consideration to determine sufficiency.

HOUSING SUPPLEMENTARY PLANNING GUIDANCE "HOUSING SPG" (LONDON PLAN, MARCH 2016, UPDATED IN 2017)

- 3.8 The Mayor published a Supplementary Planning Guidance on Housing in March 2016. The London Plan sets out the policy framework for development in London. The Supplementary Planning Guidance, 'provides guidance on a range of strategic policies including housing supply, residential density, housing standards, build to rent developments, student accommodation and viability appraisals.'
- 3.9 The Housing SPG moves away from the rigid application of the national numerical values provided in the BRE Handbook. Paragraph 1.3.45 states that:

"an appropriate degree of flexibility needs to be applied when using BRE Guidelines to assess the daylight and sunlight impacts of new development on surrounding properties, as well as within new developments themselves. Guidelines should be applied sensitively to higher density development, especially in opportunity areas, town centres, large sites and accessible locations, where BRE advice suggests considering the use of alternative targets. This should take into account local circumstances; the need to optimise housing capacity; and scope for the character and form of an area to change over time."

3.10 Paragraph 1.3.46 further states that:

"The degree of harm on adjacent properties and the daylight targets within a proposed scheme should be assessed drawing on broadly comparable residential typologies within the area and of a similar nature across London. Decision makers should recognise that fully optimising housing potential on large sites may necessitate standards which depart from those presently experienced, but which still achieve satisfactory levels of residential amenity and avoid unacceptable harm."

3.11 To optimise development the GLA recognises that the definition of acceptable living environments should be based on the wider concept of amenity. Paragraph 1.2.41 states that:

"planned redevelopment can also deliver a higher standard of new accommodation, improved residential amenity and design quality, together with affordable housing provision. Boroughs and other partners are encouraged to take this."

3.12 Paragraph 2.3.46 suggests that:

"Where direct sunlight cannot be achieved in line with Standard 32, developers should demonstrate how the daylight standards proposed within a scheme and individual units will achieve good amenity for residents. They should also demonstrate how the design has sought to optimise the amount of daylight and amenity available to residents, for example, through the design, colour and landscaping of surrounding buildings and spaces within a development."

3.13 Paragraph 2.3.47 further suggests that the:

"BRE guidelines on assessing daylight and sunlight should be applied sensitively to higher density development in London, particularly in central and urban settings, recognising the London Plan's strategic approach to optimise housing output (Policy 3.4) and the need to accommodate additional housing supply in locations with good accessibility suitable for higher density development (Policy 3.3). Quantitative standards on daylight and sunlight should not be applied rigidly, without carefully considering the location and context and standards experienced in broadly comparable housing typologies in London."

- 3.14 A more flexible and holistic approach to the national numerical standards should be applied. The Housing SPG policy states that "broadly comparable residential typologies" should be the alternative targets. This is a reasoned approach and there are many areas in London that do not achieve the national numerical values provided in the BRE guidelines, but which provide successful living environments.
- 3.15 To summarise, the SPG;
 - Calls for an appropriate degree of flexibility in the application of the BRE guidance to the particular circumstances of London;
 - Recommends that the BRE guidance is applied sensitively to high density development, especially in areas such as town centres, where alternative targets (from the normal standards) may be more appropriate;
 - Suggests that the application of the BRE guidance needs to be consistent with optimising housing capacity and growth generally in recognition of the need for change in an area;
 - Advises that comparisons should be made with the daylight and sunlight values achieved in comparable areas and typologies across London (rather than strictly with the national numerical values); and
 - Notes that to fully optimise housing potential on large sites may necessitate a departure from the current "standards".

LONDON BOROUGH RICHMOND UPON THAMES LOCAL PLAN (JULY 2018)

3.16 Policy LP 8:

1. ensure the design and layout of buildings enables good standards of daylight and sunlight to be achieved in new development and in existing properties affected by new development; where existing daylight and sunlight conditions are already substandard, they should be improved where



possible;

3.17 and:

4.8.5 In assessing whether sunlight and daylight conditions are good, both inside buildings and in gardens protect the living conditions and amenity of occupants of new, existing, adjoining and neighbouring buildings as far as possible from the unreasonable impacts of new development.

3.18 and:

4.8.11 Outlook is the visual amenity enjoyed by occupants when looking out of their windows or from their garden; how pleasant an outlook is depends on what is being viewed. Loss of daylight/sunlight (based on Building Research Establishment guidance), overshadowing, loss of outlook to the detriment of residential amenity are material planning considerations; however, the loss of a private view from a property is not protected.

4.8.12 The Council's SPDs, including on Householder Extensions and External Alterations, Residential Development Standards as well as on Small and Medium Housing Sites, provide further guidance and illustrations on how to assess sunlight/ daylight, overshadowing, visual intrusion, privacy and space between buildings.

4 BRE GUIDELINES & CONTEXT METHODOLOGY

The Building Research Establishment (BRE) have set out in their handbook 'Site Layout Planning for Daylight and Sunlight – A Guide to Good Practice (2011)', guidelines and methodology for the measurement and assessment of daylight and sunlight.

BUILDING RESEARCH ESTABLISHMENT GUIDELINES 2011

- 4.1 The BRE Guidelines note that the document is intended to be used in conjunction with the interior daylight recommendations found within the British Standard BS8206-2:2008 and The Applications Manual on Window Design of the Chartered Institution of Building Services Engineers (CIBSE).
- 4.2 The BRE Guidelines provides three methodologies for daylight assessment of neighbouring properties, namely;
 - 1 The Vertical Sky Component (VSC);
 - 2 The No Sky Line (NSL); and
 - ³ The Average Daylight Factor (ADF).
- 4.3 For daylight to be compliant (in accordance with figure 20 of the Guide), both the VSC and NSL tests have to be met.
- 4.4 The BRE Guidelines suggest that the ADF assessment should only be used to "check that adequate daylight is provided in new rooms", rather than existing buildings.
- 4.5 There is one methodology provided by the BRE Guidelines for sunlight assessment, denoted as Annual Probable Sunlight Hours (APSH).
- 4.6 Appendix 02 of this report elaborates on the mechanics of each of the above assessment criteria, explains the appropriateness of their use and the parameters of each specific recommendation.



5 DAYLIGHT & SUNLIGHT IMPACTS TO NEIGHBOURING PROPERTIES

This section details the daylight and sunlight impacts in relation to the relevant properties neighbouring the Site.

5.1 A three-dimensional computer model of the Site and surrounding properties was produced to carry out the relevant technical studies. All relevant assumptions made in producing this model can be found in Appendix 01.

SURROUNDING PROPERTIES

- 5.2 GIA have identified the following properties as relevant for daylight and sunlight assessment:
 - 41 King Street;
 - 37-39 King Street;
 - 35 King Street;
 - 29-33 King Street;
 - 27 King street;
 - 23-25 King Street;
 - 21 King Street;
 - 19 King Street;
 - 17 King Street;
 - 15 King street;
 - 13 King Street;
 - 11 King Street;
 - 9 King Street;
 - 7 King street;
 - 5 King Street;
 - 3 King Street;
 - 1a Water Lane;
 - 1 Water Lane;
 - 3 Water Lane;
 - 5-7 Water Lane;
 - 9 Water Lane;
 - 11 Water Lane;
 - 13 Water Lane;
 - 15 Water Lane;
 - 17 Water Lane;
 - 19 Water Lane;
 - 21 Water Lane;
 - 2 The Embankment; and
 - 2 Eyot Lodge.
- 5.3 The following properties adhere to the numerical values set out within the BRE Guidelines and are not discussed further:
 - 41 King Street;
 - 37-39 King Street;
 - 35 King Street;

- 29-33 King Street;
- 27 King street;
- 23-25 King Street;
- 21 King Street;
- 19 King Street;
- 17 King Street;
- 15 King street;
- 13 King Street;
- 11 King Street;
- 9 King Street;
- 7 King street;
- 5 King Street;
- 3 King Street;
- 1a Water Lane;
- 1 Water Lane;
- 3 Water Lane;
- 19 Water Lane;
- 21 Water Lane;
- 2 The Embankment; and
- 2 Eyot Lodge.
- 5.4 Where changes in daylight and sunlight occur to the remaining properties, the impacts are fully discussed in the following sections. All results can be found in Appendix 04.
- 5.5 To assist the readers understanding of the surrounding properties and window locations, we have produced window maps which are enclosed within this report.

DISCUSSION OF RESULTS

5-7 Water Lane

- 5.6 This property is located to the north east of the development site.
- 5.7 GIA have not obtained floor plans for this property and as such standard assumptions have been used.
- 5.8 The windows serving this property adhere to the VSC daylight test.
- 5.9 All windows serving this property will also adhere to the sunlight (APSH) test.
- 5.10 In relation to the NSL analysis of the five rooms tested, four will experience BRE transgressions.
- 5.11 The change in NSL is c.22-40% against the BRE recommendation of no more than a 20% change from existing value.
- 5.12 Three of the four rooms will retain a view of the sky dome to c.45-66% of the room area. Where there

is a potential to see sky at the working plane, there is a potential to receive natural light and as such, nearly 50% or more, of all three rooms will still have the potential to receive natural night.

- 5.13 The remaining room, will only see a change in the No Sky Line of 1.8sqm.
- 5.14 In conclusion, although there are changes to the No Sky Line test, the BRE generally recommend that the NSL test is not undertaken where floor plans are unknown and as such, in consideration of the fact that the VSC and APSH tests are met, it is our opinion that the change in daylight to this property is reasonable.



Figure 04: Window Maps showing 5-7 Water Lane



- 5.15 This property is located to the north east of the development site.
- 5.16 GIA do not have floor plans for this property, however, we have been able to ascertain some of the room uses through our PointCloud survey.
- 5.17 GIA have identified five rooms served by six windows.
- 5.18 This property will adhere to the sunlight test.
- 5.19 Looking at the VSC analysis, of the six windows tested, three will comply with the BRE Guide.
- 5.20 The three that do not comply with the Guide will see changes of c.21-24%. This is against the permissible 20% change.
- 5.21 These three windows will also retain a VSC value of c.21-26.7%. The BRE recommend that the 27% VSC is an ideal target value.
- 5.22 In consideration of the high retained values and the

small breach to the BRE Guide, it is our opinion that the change to the VSC is reasonable.

- 5.23 When looking at the No Sky Line assessment of the five rooms tested, four will comply with the Guide.
- 5.24 The one room that will see a BRE transgression retains a view of the sky at working plane to c.66% of the room area.
- 5.25 Where there is a potential to see sky at the working plane, there is a potential to receive natural light and as such, a large proportion of this room will have the potential to receive natural night.
- 5.26 In conclusion, although there are changes in daylight to this property it is our opinion that the retained daylight values are reasonable in the context of the location of this property.



Figure 05: Window Maps showing 9 Water Lane

- 5.27 This property is located to the east of the development site.
- 5.28 GIA have not been able to obtain floor plans for this property, however, we have been able to ascertain some of the room uses based on scan data.
- 5.29 On the basis of our technical analysis this property would adhere to the BRE Guide in relation to the sunlight (APSH) and therefore no further consideration is required.
- 5.30 GIA have identified three windows serving three rooms within this property.
- 5.31 Of the three windows tested, one will adhere to the VSC test. Two will experience transgressions of c.23-26% against the permissible 20%.
- 5.32 It should be noted that these two windows will retain a VSC value of 21-26% against the 27% ideal noted within the BRE.

- 5.33 It is our opinion that the retained values are reasonable in the context.
- 5.34 When looking at the NSL analysis, two of the rooms would adhere to the BRE Guide.
- 5.35 The one room that experiences a transgression will still retain a view of the sky dome at the working plane to 65% of the room area.
- 5.36 Where there is a potential to see sky at the working plane, there is a potential to receive natural light and as such, a large proportion of this room will have the potential to receive natural night.
- 5.37 In conclusion, although there are breaches of the BRE Guide in relation to daylight matters, it is our opinion that the retained values are reasonable. .

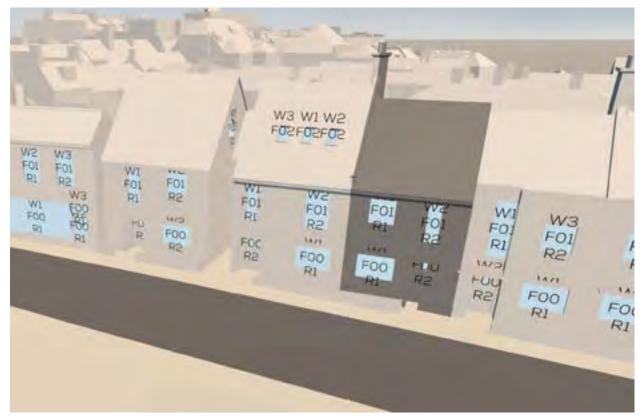


Figure 06: Window Maps showing 11 Water Lane



- 5.38 This property is located to the east of the development site.
- 5.39 GIA have not been able to obtain floor plans for this property and therefore we have used our standard assumptions.
- 5.40 GIA have identified two rooms served by three windows.
- 5.41 In relation to the sunlight (APSH) analysis this property will fully adhere to the BRE Guide.
- 5.42 Of the three windows tested for VSC, two will adhere to the Guide. One will experience an alteration of 26% against the 20% permissible within the BRE. This window will retain a VSC value of 22% against the 27% ideal.
- 5.43 It is therefore our opinion that the retained value is contextually appropriate.
- 5.44 In relation to the NSL assessment of the two rooms

one will adhere to the BRE Guide. The one room that experiences a transgression will retain a view of the sky dome to c.70% of the room area.

- 5.45 Where there is a potential to see sky at the working plane, there is a potential to receive natural light and as such, a large proportion of this room will have the potential to receive natural night
- 5.46 In conclusion, although there are breaches of the BRE Guide in relation to daylight matters, it is our opinion that the retained values are reasonable.



Figure 08: Window Maps showing 13 Water Lane

- 5.47 This property is located to the east of the development site.
- 5.48 GIA have not been able to obtain floor plans for this property and therefore we have used our standard assumptions.
- 5.49 GIA have identified two rooms served by three windows.
- 5.50 In relation to the sunlight (APSH) analysis this property will fully adhere to the BRE Guide.
- 5.51 Of the three windows tested for VSC, two will adhere to the Guide. One will experience an alteration of c.26% against the 20% permissible within the BRE. T
- 5.52 his window will retain a VSC value of c.23% against the 27% ideal. It is therefore our opinion that the retained value is reasonable.
- 5.53 In relation to the NSL assessment of the two rooms one will adhere to the BRE Guide. The one room that

experiences a transgression will retain a view of the sky dome to 55% of the room area.

- 5.54 Where there is a potential to see sky at the working plane, there is a potential to receive natural light and as such, a large proportion of this room will have the potential to receive natural night
- 5.55 In conclusion, although there are breaches of the BRE Guide in relation to daylight matters, it is our opinion that the retained values are reasonable.




Figure 09: Window Maps showing 15 Water Lane



- 5.56 This property is located to the east of the development site.
- 5.57 GIA have not been able to obtain floor plans for this property, however, we have been able to ascertain some of the room uses based on scan data.
- 5.58 In relation to the sunlight (APSH) analysis this property will fully adhere to the BRE Guide.
- 5.59 GIA have identified three rooms served by three windows.
- 5.60 Of the three windows tested two will adhere to the BRE Guide in relation to the VSC test.
- 5.61 The one room that experiences a transgression will see a c.21% change against the permissible 20%. This room will also retain a VSC value of 24% against the 27% ideal.
- 5.62 In relation to the NSL assessment all rooms will

adhere to the BRE Guide.

5.63 In conclusion, although there are breaches of the BRE Guide in relation to daylight matters, it is our opinion that the retained values are reasonable.

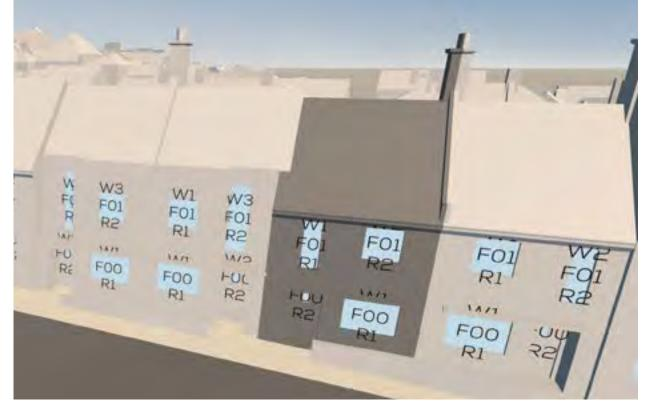


Figure 10: Window Maps showing 17 Water Lane

6 CONCLUSIONS

GIA have undertaken a daylight and sunlight assessment in relation to the Proposed Development at Twickenham Riverside. The technical analysis has been undertaken in accordance with the BRE Guidelines.

- 6.1 When constructing buildings in an urban environment, alterations in daylight and sunlight to adjoining properties are often unavoidable. The numerical guidance given in the BRE document should be treated flexibly.
- 6.2 Our technical analysis shows that following the implementation of the Proposed Development the majority of the surrounding properties will adhere to the BRE Guide.
- 6.3 Where breaches of guidance occur the retained values are very high and considered to be reasonable in the context.
- 6.4 In conclusion, although there are breaches of the BRE Guide we do not consider these to be significant in the overall context.





For further details please contact us on:

LONDON

⊤ 020 7202 1400

E mail@gia.uk.com

The Whitehouse Belvedere Road London SE1 8GA

MANCHESTER

⊤ 0161 672 5100

E manchester@gia.uk.com

2 Commercial Street Manchester M15 4RQ

BELFAST

⊤ 02892 449 674

E belfast@gia.uk.com

River House 48-60 High Street Belfast BT1 2BE

BRISTOL

⊤ 0117 374 1504 E bristol@gia.uk.com

10 Victoria Street Bristol, Avon BS1 6BN

DUBLIN

⊤ 020 7202 1400

E hello@giasurveyors.ie

77 Lower Camden Street Dublin, Ireland D02 XE80

Twickenham Riverside IMPACT ON NEIGHBOURING PROPERTIES REPORT: APPENDICES





July 2021



DAYLIGHT & SUNLIGHT

IMPACT ON NEIGHBOURING PROPERTIES REPORT: APPENDICES

Twickenham Riverside

London Borough Richmond upon Thames

15 March 2021 GIA No: **17085** Fee Quote: **FP01Rev01**



PROJECT DATA:		
Client	London Borough Richmond upon Thames	
Architect	Hopkins Architects	
Project Title	Twickenham Riverside	
Project Number	17085	
REPORT DATA:		
Report Title	Impact on Neighbouring Properties Appendices	
GIA Department	Daylight & Sunlight	
Dated	15 March 2021	
Fee Quote	FP01 Rev01	
Prepared by	MM	
Checked by	MM	
Туре	Final	
Revisions	No: Date: Notes:	Signed:

SOURCES OF INFORMATION:

Information Received	IR-06/ IR-07/ IR-10
Release Number	Rel_01
Issue Number	01
Site Photos	GIA / Google
3D models	GIA surveys
OS Data	FIND Maps

DISCLAIMER:

This report has been prepared for London Borough Richmond upon Thames by GIA as their appointed Daylight & Sunlight consultants. It is accurate as at the time of publication and based upon the information we have been provided with as set out in the report. It does not take into account changes that have taken place since the report was written nor does it take into account private information on internal layouts and room uses of adjoining properties unless this information is publicly available.



© Crown copyright and database rights 2018. OS 100047514

CONTENTS

APPENDIX 01

USER TIP: Click any heading to go directly to that content.

ASSUMPTIONS APPENDIX 02 PRINCIPLES OF DAYLIGHT, SUNLIGHT & OVERSHADOWING

APPENDIX 03 DRAWINGS 21 EXISTING 23 PROPOSED 27

APPENDIX 04 **RESULTS & CONTOURS** EXISTING V PROPOSED (RESULTS) EXISTING V PROPOSED (CONTOURS) 43

USER TIP: Return to the contents list from any page by clicking on the GIA logo.



з

7





APPENDIX 01 ASSUMPTIONS

01

- A 1.1 A measured survey has been carried out by GIA. This has been used to understand the base levels and heights of the surrounding buildings and the location and size of those apertures that surround and face the site. This survey was carried out in October 2020. Any change to the surrounding environment since GIA carried out the survey has not been captured.
- A1.2 Where buildings were beyond the scope of the survey or were unable to be scanned due to foliage or inherent site constraints GIA have used a mix of site photographs and OS information to estimate as closely as possible the position of buildings and windows within the relevant elevations.

02

A1.3 GIA have sought to create the most accurate 3D model possible based on the data available, however, a degree of tolerance should be applied.

03

A 1.4 The scope of buildings assessed has been determined as a reasonable zone which considers both the scale of the proposed scheme and the proximity of those buildings which surround and face the site. There may be properties outside of the considered scope that are affected by the scheme, however, no significant effects are anticipated.

04

A15 The property uses have been ascertained by reference to a Valuation Office Agency search carried out in August 2020 and based upon external observations during the point cloud survey.

05

- A 1.6 GIA have obtained full or partial floor plans for the following properties:
 - 9 King Street; and
 - 7 King Street.
- A 1.7 These layouts have been incorporated into our 3D computer model. It is reasonable to assume that these layouts have been implemented, however, GIA would require access to confirm this.

06

A 1.8 Where GIA have not been able to source detailed internal floor-plans reasonable assumptions as to the internal layouts of the rooms behind the fenestration have been made. This is normal practice where access to adjoining properties is undesirable in terms of development confidentiality. Unless the building form dictates otherwise, we assume a standard 4.2m deep room (14ft) for residential properties.

07

A1.9 Floor levels have been assumed for adjoining properties as access has not been obtained. This dictates the level of the working plane which is the point at which the No Sky Line assessments are carried out.

08

A 1.10 GIA have discounted rooms that appear to be or are confirmed to be bathrooms, hallways, circulation space etc. These rooms are not considered to be habitable and thus do not require assessment in accordance with the BRE Guidelines. INTENTIONALLY BLANK PAGE



APPENDIX 02 PRINCIPLES OF DAYLIGHT, SUNLIGHT & OVERSHADOWING



APPENDIX 02 PRINCIPLES OF DAYLIGHT, SUNLIGHT & OVERSHADOWING

The Building Research Establishment (BRE) have set out in their handbook 'Site Layout Planning for Daylight & Sunlight: A Guide to Good Practice 2nd edition (2011)', guidelines and methodology for the measurement and assessment of daylight and sunlight.

BACKGROUND & CONTEXT

- A 2.1 The quality of amenity and open spaces is often stipulated within planning policy for protection or enhancement and is often a concern for adjoining owners and other interested parties.
- A 2.2 The BRE Guidelines provide advice on site layout planning to determine the quality of Daylight and Sunlight within open spaces between buildings.
- A 2.3 The BRE Guidelines note that the document is intended to be used in conjunction with the interior Daylight recommendations found within the British Standard BS8206-2:2008 and The Applications Manual on Window Design of the Chartered Institution of Building Services Engineers (CIBSE).
- A 2.4 The BRE Guidelines are typically referred to for daylight and sunlight amenity issues, however, they were not intended to be used as an instrument of planning policy, nor were the figures intended to be fixedly applied to all locations.
- A 2.5 In the introduction of 'Site Layout Planning for Daylight and Sunlight (2011)', section 1.6 (page 1), states that:-

"The guide is intended for building designers and their clients, consultants and planning officials. The advice given here is not mandatory and this document should not be seen as an instrument of planning policy. Its aim is to help rather than constrain the designer. Although it gives numerical guidelines, these should be interpreted flexibly because natural lighting is only one of many factors in site layout design (see Section 5). In special circumstances the developer or Planning Authority may wish to use different target values. For example, in an historic city centre, or in an area with modern high rise buildings, a higher degree of obstruction may be unavoidable if new developments are to match the height and proportions of existing buildings".1

A 2.6 Paragraph 2.2.3 (page 7) of the document states:-

"Note that numerical values given here are purely advisory. Different criteria may be used, based on the requirements for daylighting in an area viewed against other site layout constraints".²

- A 2.7 The numerical criteria suggested by the BRE are therefore designed to provide industry advice/ guidance to plan/design with daylight in mind. Alternative values may be appropriate in certain circumstances such as highly dense urban areas around London. The BRE approach to creating alternative criteria is detailed within Appendix F of the Document.
- A 2.8 The BRE Guidelines state that they are;

"intended for use for rooms in adjoining dwellings where daylight is required, including living rooms, kitchens and bedrooms. Windows to bathrooms, toilets, storerooms, circulation areas and garages need not be analysed."³

- A 2.9 They are therefore primarily designed to be used for residential properties however, the BRE Guidelines continue to state that they may be applied to any existing non-residential buildings where there may be a reasonable expectation of daylight including; schools, hospitals, hostels, small workshop and some offices.
- A 2.10 It is important to note, however, that this document is a guide and states that its aim *"is to help rather than constrain the designer"*⁴.
- A 2.11 The document provides advice, but also clearly states that "it is purely advisory and the numerical target values within it may be varied to meet the needs of the development and its location."⁵
- A 2.12 Many Local Planning Authorities consider daylight and sunlight an important factor for determining planning applications. Policies refer to both the protection of daylight and sunlight amenity within existing properties as well as the creation of proposed dwellings with high levels of daylight and sunlight amenity.
- A 2.13 In terms of considering what is a material deterioration in light, Local Authorities typically refer to the BRE Guide. Although Local Authorities will look to the BRE Guide to understand impacts it is their Planning Policies that will determine whether the changes in light should be a reason for refusal at planning.
- A 2.14 It is an inevitable consequence of the built up urban environment that Daylight and Sunlight will be more limited in dense urban areas. It is well acknowledged

that in such situations there may be many other conflicting and potentially more important planning and urban design matters to consider other than just the provision of ideal levels of Daylight and Sunlight.

A 2.15 The following sections extract relevant sections from the Guide.

DAYLIGHT

- A 2.16 The BRE Guidelines provide three methodologies for daylight assessment, namely;
 - ¹ The Vertical Sky Component (VSC);
 - 2 The No Sky Line (NSL); and
 - ³ The Average Daylight Factor (ADF).

Vertical Sky Component (VSC)

A 2.17 The Vertical Sky Component (VSC) method is described in the BRE Guidelines as the;

"Ratio of that part of illuminance, at a point on a given vertical plane, that is received directly from a CIE standard overcast sky, to illuminance on a horizontal plane due to an unobstructed hemisphere of this sky. Usually the 'given vertical plane' is the outside of a window wall. The VSC does not include reflected light, either from the ground or from other buildings"⁶

- A 2.18 Put simply, the VSC provides an assessment of the amount of skylight falling on a vertical plane (generally a window) directly from the sky, in the circumstance of an overcast sky (CIE standard).
- A 2.19 The national numerical value target "ideal" for VSC is 27%. The BRE Guidelines advise that upon implementation of a development, a window should retain a VSC value of 27% or at least 0.8 of its former value (i.e. no more than a 20% change).⁷
- A 2.20 This form of assessment does not take account of window size, room use, room size, window number or dual aspect rooms. The assessment also assumes that all obstructions to the sky are 100% non-reflective.
- A 2.21 The VSC calculation has been undertaken in both the existing and proposed scenarios so as to make a comparison.
- A 2.22 The image in Figure 01 depicts a waldram diagram which is used to calculate the VSC. The existing buildings are solidly pictured with the proposed scheme semi-transparent in the foreground.




Figure 01: Waldram diagram

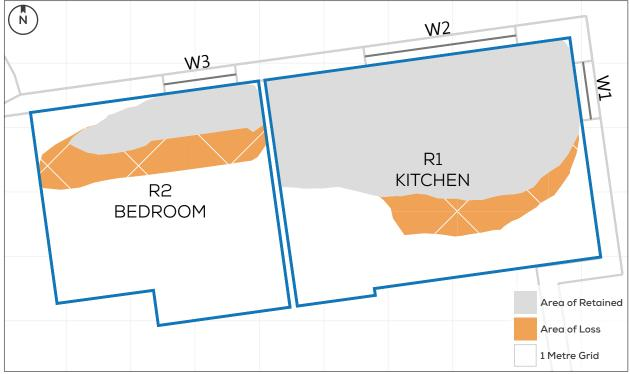


No Sky Line (NSL)

- A 2.23 The BRE recommends the No Sky Line (NSL) method where internal layouts are known.
- A 2.24 The No Sky Line (NSL) method is described as "the outline on the working plane of the area from which no sky can be seen."⁸
- A 2.25 In summary, the NSL calculation assesses where the sky can and cannot be seen from inside a room at the working plane, *"in houses the working plane is* assumed to be horizontal and 0.85m high".⁹
- A 2.26 The change in position of the NSL between the existing and proposed scenario is then calculated. This change can be illustrated on a contour plot, an example of which can be found in Figure 02.
- A 2.27 The BRE Guidelines state at paragraph 2.2.9 that;

"If, following construction of a new development, the no sky line moves so that the area of the existing room, which does receive direct skylight, is reduced to less than 0.8 times its former value this will be noticeable to the occupants, and more of the room will appear poorly lit. This is also true if the no sky line encroaches on key areas like kitchen sinks and worktops."¹⁰

- A 2.28 If the NSL experiences more than a 20% change from the existing situation then, in accordance with the strict application of the national numerical values, the change in daylight would be noticeable to the occupants.
- A 2.29 This assessment takes the number and size of windows serving a room into account however, there is no qualitative assessment of the light in the room, only where sky can or cannot be seen.





Decision Chart (Figure 20 of the BRE Guide)

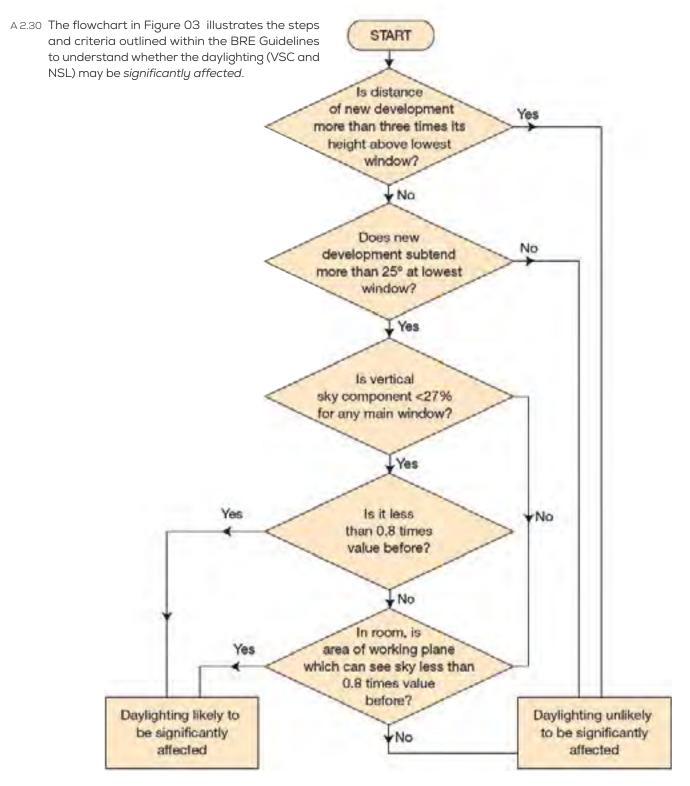


Figure 03: BRE Decision Chart (Figure 20): diffuse daylight in existing buildings. This does not include an assessment of rights to light issues, which a developer may need to consider separately



Average Daylight Factor (ADF)

- A 2.31 The Average Daylight Factor (ADF) is defined within the 2011 BRE Guidelines as the 'ratio of total daylight flux incident on the working plane to the area of the working plane, expressed as a percentage of the outdoor illuminance on a horizontal plane due to an unobstructed CIE standard overcast sky. Thus a 1% ADF would mean that the average indoor illuminance would be one hundredth the outdoor unobstructed illuminance'.¹¹
- A 2.32 This calculation considers not only the amount of skylight falling on the vertical face of the window, but also the glazing size, transmittance value, average reflectance, room area and room use. It is therefore a more detailed analysis of the daylight levels within a room.
- A 2.33 British Standard 8206-2 quotes a number of recommended ADF levels based on room use. The ADF criteria is the prescribed methodology for evaluating the Daylight within proposed accommodation and the values referenced by the BRE Guidelines can be found in the British Standard document BS8206 Part II. The values for those rooms that are most relevant for our assessments are:
 - Bedrooms 1% ADF
 - Living rooms 1.5% ADF
 - Kitchens 2% ADF¹²
- A 2.34 Where one room serves more than one purpose, the minimum ADF should be that for the room type with the highest value.
- A 2.35 As per the British Standard Lighting for buildings - Part 2: Code of practice for daylighting the ADF value should be 5%+ for a well daylit space:

"Where a predominantly daylit appearance is wanted, the criteria given in 5.5.2 and 5.5.3 should be adopted. The average daylight factor... is used as the measure of general illumination from skylight.

5.5.2 If electric is not normally tp b eused during daytime, the average daylight factor should not be less than 5%

5.5.3 If electric lighting is to be used throughout daytime, the average daylight factor should not be less than 2%.."¹³

- A 2.36 Appendix F of the BRE guidance states that, though not being generally recommended, the use of the ADF for loss of light to existing buildings can be appropriate in some situations:
 - where the existing building is one of a series of new buildings that are being built one after another;
 - where the existing building is proposed (i.e. consented) but not built;
 - where the developer of the new building also owns the existing nearby building and proposes to carry out improvements to the existing building;
 - where the developer also owns the existing nearby building and the affected rooms are either unoccupied or would be occupied by different people following construction of the new building.¹⁴

SUNLIGHT

Annual Probable Sunlight Hours (APSH)

- A 2.37 The BRE Guidance suggests that to understand sunlight impacts to a property an assessment
- A 2.38 of Annual Probable Sunlight Hours (APSH) is undertaken. The APSH is defined as:

"the long-term average of the total number of hours during a year in which direct sunlight reaches the unobstructed ground (when clouds are taken into account)"¹⁵

- A 2.39 In interpreting the results, the BRE Guidance states that the Sunlight to a window may be adversely affected if a point at the centre of a window:
 - receives less than 25% of annual probable sunlight hours, or less than 5% of annual probable sunlight hours between 21 September and 21 March, and
 - receives less than 0.8 times its former sunlight hours during either period, and
 - has a reduction in sunlight received over the whole year greater than 4% of annual probable sunlight hours."¹⁶
- A 2.40 To understand the potential sunlight impacts therefore, all windows facing within 90 degrees of due south and overlooking the development have been assessed for APSH.

- A 2.41 The image in Figure 04 depicts the APSH sun spots on a waldram diagram. The existing buildings are solidly pictured with the proposed scheme semi-transparent in the foreground. The yellow spots indicate summer sun and the blue spots indicate winter sun.
- A 2.42 The number of sun spots is calculated for both the whole year and during the winter period (21 September to 21 March), prior to an obstruction and after the obstruction is put in place. This provides a percentage of APSH for each of the time periods for each window assessed.
- A 2.43 The BRE Guidelines note that:

"all main living rooms of dwellings...should be checked if they have a window facing within 90° of due south. Kitchens and bedrooms are less important, although care should be taken not to block too much sun: and

"If the main living room to a dwelling has a main window facing within 90° of due north, but a secondary window facing within 90° of due south, sunlight to the secondary window should be checked."¹⁷

A 2.44 The BRE Guidelines set out the overall methodology and criteria for the assessment of Sunlight in Chapter 3. The BRE Guidelines state:

"To assess loss of sunlight to an existing building, it is suggested that all main living rooms of dwellings, and conservatories, should be checked if they have a window facing within 90 degrees of due south. Kitchens and bedrooms are less important, although care should be taken not to block too much sun.

A point at the centre of the window on the outside face of the window wall may be taken.

If this window reference point can receive more than one quarter of Annual Probable Sunlight Hours [25%], including at least 5% of APSH in the winter months between 21 September and 21 March, then the room should still receive enough sunlight.

Any reduction in sunlight access below this level should be kept to a minimum. If the available sunlight hours are both less than the amount above and less than 0.8 times their former value, either over the whole year or just during the winter months (21 September - 21 March), then the occupants of the existing building will notice the loss of sunlight; if the overall annual loss is greater than 4% of APSH, the room may appear colder and less cheerful and pleasant."¹⁸



Figure 04: Waldram diagram



OVERSHADOWING

A 2.45 The BRE guidance in respect of overshadowing of amenity spaces is set out in section 3.3 of the handbook. Here it states as follows:

> "Good site layout planning for daylight and sunlight should not limit itself to providing good natural lighting inside buildings. Sunlight in the spaces between buildings has an important impact on the overall appearance and ambiance of a development. It is valuable for a number of reasons:

- To provide attractive sunlit views (all year)
- To make outdoor activities, like sitting out and children's play more pleasant (mainly during the warmer months)
- To encourage plant growth (mainly in spring and summer)
- To dry out the ground, reducing moss and slime (mainly during the colder months)
- To melt frost, ice and snow (in winter)
- To dry clothes (all year)"¹⁹
- A 2.46 It must be acknowledged that in urban areas the availability of sunlight on the ground is a factor which is significantly controlled by the existing urban fabric around the site in question and so may have very little to do with the form of the development itself. Likewise, there may be many other urban design, planning and site constraints which determine and run contrary to the best form, siting and location of a proposed development in terms of availability of sun on the ground.

Sun Hours on Ground & Transient Overshadowing

- A 2.47 The Sun Hours on Ground (SHOG) method of overshadowing assessment uses a simulation software to determine the areas which receive direct Sunlight and those which do not.
- A 2.48 The BRE Guidelines suggest that the Spring Equinox (21 March) is a suitable date for the assessment as this is the midpoint of the sun's position throughout the year. Using specialist software, the path of the sun is tracked to determine where the sun would reach the ground and where it would not.

"It is recommended that for it [an amenity space] to appear adequately sunlit throughout the year at least half of a garden or amenity area should receive at least two hours of sunlight on 21 March. If as a result of new development an existing garden or amenity area does not meet the above, and the area which can receive two hours of sun on 21 March is less than 0.8 times its former value, then the loss of sunlight is likely to be noticeable."²⁰

- A 2.49 The Transient Overshadowing study is recommended where large buildings are proposed which may affect a number of gardens or open spaces. For the purpose of this assessment, the shadow is mapped at hourly intervals (from sun rise to sun set) on the following dates:
 - 21 March (Spring equinox)
 - 21 June (Summer solstice)
 - 21 December (Winter solstice)
- A 2.50 The September equinox is not assessed as this would provide the same results as those for 21 March.
- A 2.51 The BRE guidelines do not provide any criteria for Transient Overshadowing.

BRE GUIDELINES: ADDITIONAL DAYLIGHT AND SUNLIGHT TESTS

Daylight - VSC and APSH to Rooms

A 2.52 As outlined within the BRE Guidelines the VSC value is calculated for each window; however -

"If a room has two or more windows of equal size, the mean of their VSC's may be taken".²¹

A 2.53 Although not strictly in accordance with the BRE methodology, where a room is served by two or more windows of the same or different sizes, the VSC value to the room can be calculated by applying an average weighting calculation to understand the VSC value to the room. The formula used is as follows;

 $\Sigma(Vn^*An) / \Sigma An$

Where:

V = window VSC A = window area n = the number of windows

A 2.54 The BRE provide a methodology to calculate APSH in relation to the room and window.

"If a room has multiple windows on the same walls or adjacent walls, the highest value of ASPH should be taken. If a room has two windows on opposite walls, the ASPH due to each can be added together."²²

- A 2.55 The above extract of the BRE is in relation to proposed units rather than existing buildings. It does, however, make sense to apply this methodology to existing rooms. A room served by multiple windows could receive the benefit of Sunlight entering from all of them and not just one.
- A 2.56 GIA calculate the APSH room assessment in the following way:
 - ¹ The sunlight hours (both winter and annual) are calculated for each window. Instead of simply returning the overall per cent pass rate, i.e. one figure for winter, and one for the whole year, the yes/no result of each of the 100 sun spots is tracked. For this accounting to work, each sun dot needs to be assigned a unique identifier, e.g. from 1 to 100;

- ² The sets of 100 sun spots are combined for each room using Boolean logic, i.e. conjunctions of yes/ no values. The outcome of this step is a set of 100 yes/no values corresponding to the 100 sun spots, but on a per-room basis. Each per-room dot is counted if it is unobstructed for at least one of its windows; and
- ³ The unobstructed sun dots for the room are summed up and expressed as a percentage of the total number of annual and winter spots. This returns the per-room pass rate consistent with Section 3.1.10 of BR 209.

Balconies/Overhangs

A 2.57 The BRE recognises that existing architectural features on neighbouring buildings such as balconies and overhangs inherently restrict the quantum of skylight to a window. The BRE Guidelines note on page 5, paragraph 2.1.17 and page 8, paragraph 2.2.11:

> "This is a particular problem if there are large obstructions opposite; with the combined effect of the overhang and the obstruction, it may be impossible to see the sky from inside the room, and hence to receive any direct skylight or sunlight at all."

"Existing windows with balconies above them typically receive less daylight. Because the balcony cuts out light from the top part of the sky, even a modest obstruction opposite may result in a large relative impact on the VSC, and on the area receiving direct skylight. One way to demonstrate this would be to carry out an additional calculation of the VSC and the area receiving direct skylight, for both the existing and proposed situations, without the balcony in place."²³

A 2.58 As noted by the BRE Guidelines, where there are existing overhanging features larger reductions in skylight and sunlight may be unavoidable and alternative criteria can be used. The guidance suggests that in such situations a calculation is carried out that excludes the balcony or the obstruction.



DAYLIGHT - MIRROR MASSING & ADJOINING DEVELOPMENT LAND

Alternative target Values for Skylight and Sunlight Access "Mirror Massing"

- A 2.59 The BRE Guidelines provide a calculation for the VSC and APSH analysis to quantify an appropriate alternative value based on the context of an environment. This approach is known as the 'mirror image' analysis (see Figure 05).
- A 2.60 The BRE notes:

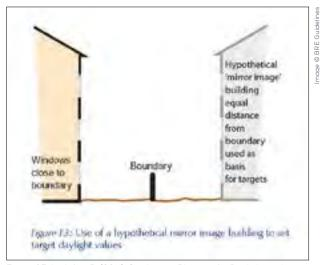
"where an existing building has windows that are unusually close to the site boundary and taking more than their fair share of light. Figure 3 shows an example where side windows of an existing building are close to the boundary. To ensure that new development matches the height and proportions of existing buildings, the VSC and APSH targets for these windows could be set to those for a 'mirror-image' building of the same height and size, an equal distance away on the other side of the boundary."²⁴

- A 2.61 This analysis is used to understand the levels of Daylight (VSC) and Sunlight (APSH) that would be experienced by an extant neighbouring property if there were a building of the same height and extent opposite.
- A 2.62 The mirror image assessment is fairly simplistic and is not, therefore, easily applied to large and complex site footprints which are not all built at equal distances from the site boundary or of the same footprint.

Adjoining Development Land

- A 2.63 The "Adjoining Development Land" analysis provided within the BRE Guidelines is a simple test to ensure that a proposal is a reasonable distance from the boundary so as to "enable future nearby developments to enjoy a similar access to daylight."
- A 2.64 The BRE comments that:

"The diffuse daylight coming over the boundary may be quantified in the following way. As a first check, draw a section in a plane perpendicular to the boundary (Figure 21). If a road separates the two sites then the centre line of the road should





be taken. Measure the angle to the horizontal subtended at a point 1.6 m. above the boundary by the proposed new buildings. If this angle is less than 43 ° then there will normally still be the potential for good daylighting on the adjoining development site (but see Sections 2.3.6 and 2.3.7)."²⁵

"The guidelines above should not be applied too rigidly. A particularly important exception occurs when the two sites are very unequal in size and the proposed new building is larger in scale than the likely future development nearby. This is because the numerical values above are derived by assuming the future development will be exactly the same size as the proposed new building (Figure 22). If the adjoining sites for development are a lot smaller, a better approach is to make a rough prediction of where the nearest window wall of the future development may be; then to carry out the 'new building' analysis in Section 2.1 for this window wall."²⁶

"The 43° angle should not be used as a form generator, to produce a building which slopes or steps down towards the boundary. Compare Figure 23 with Figure 22 to see how this can result in a higher than anticipated obstruction to daylight. In Figure 23 the proposed building subtends 34° at its mirror image, rather than the maximum of 25° suggested here. In cases of doubt, the best approach is again to carry out a new building analysis for the most likely location of a window wall of a future development."²⁷

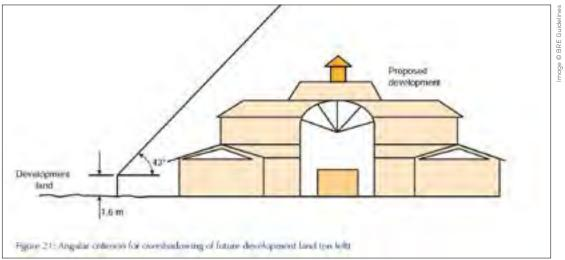


Figure 06: Littlefair, P. (2011). Site Layout Planning for Daylight and Sunlight – A Guide to Good Practice. Hertfordshire: HIS BRE Press p 11 Figure F21

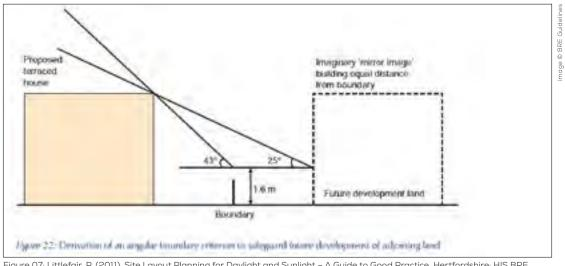


Figure 07: Littlefair, P. (2011). Site Layout Planning for Daylight and Sunlight – A Guide to Good Practice. Hertfordshire: HIS BRE Press p 12 Figure 22

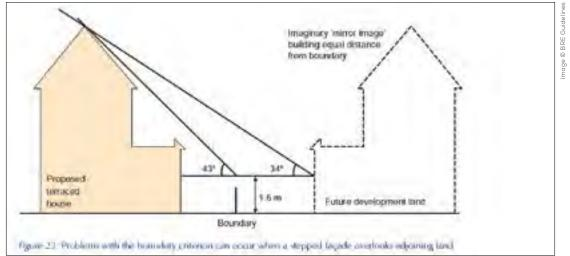


Figure 08: Littlefair, P. (2011). Site Layout Planning for Daylight and Sunlight – A Guide to Good Practice. Hertfordshire: HIS BRE Press p 12 Figure 23



A 2.65 As is outlined above the Adjoining Development Land analysis is predicated on ensuring that a proposal next to future development land is not negatively impacting the ability to develop in consideration of light matters.

Other Amenity Considerations

- A 2.66 Daylight and sunlight is one factor among many under the heading of residential amenity considerations for any given development design or planning application; others include:
 - outlook;
 - sense of enclosure;
 - privacy;
 - access to outdoor space e.g. balconies or communal garden/courtyard.

CONTEXT METHODOLOGY

A 2.67 In May 2019 the British Standard (BS8206-2:2008) was superseded by the new European Standard on daylight "BS EN 17037:2018 Daylight in buildings" but this standard is only applicable for assessing the levels of light within proposed developments. Until and unless it is revised, therefore, BR209 remains the basis for assessing impacts to neighbours and the new European Standard is not relevant for this report.

ENDNOTES

- 1 Littlefair, P. (2011). Site Layout Planning for Daylight and Sunlight – A Guide to Good Practice. Hertfordshire: IHS BRE Press, page 1, paragraph 1.6
- 2 Littlefair, P. (2011). Site Layout Planning for Daylight and Sunlight – A Guide to Good Practice. Hertfordshire: IHS BRE Press, page 7, paragraph 2.2.3
- 3 Littlefair, P. (2011). Site Layout Planning for Daylight and Sunlight – A Guide to Good Practice. Hertfordshire: IHS BRE Press, page 7 paragraph 2.2.2
- 4 Littlefair, P. (2011). Site layout Planning for Daylight and Sunlight – A Guide to Good Practice. Hertfordshire: IHS BRE Press, page 1, paragraph 1.6
- Littlefair, P. (2011). Site layout Planning for Daylight and Sunlight – A Guide to Good Practice. Hertfordshire: IHS BRE Press, page v
- 6 Littlefair, P. (2011). Site Layout Planning for Daylight and Sunlight – A Guide to Good Practice. Hertfordshire: IHS BRE Press, Glossary page viii
- Littlefair, P. (2011). Site layout Planning for Daylight and Sunlight – A Guide to Good Practice. Hertfordshire: IHS BRE Press, page 7, paragraph 2.2.7
- 8 Littlefair, P. (2011). Site layout Planning for Daylight and Sunlight – A Guide to Good Practice. Hertfordshire: IHS BRE Press, Glossary page viii
- Littlefair, P. (2011). Site layout Planning for Daylight and Sunlight – A Guide to Good Practice. Hertfordshire: IHS BRE Press, page 7, paragraph 2.2.8
- Littlefair, P. (2011). Site layout Planning for Daylight and Sunlight – A Guide to Good Practice. Hertfordshire: IHS BRE Press, page 8, paragraph 2.2.9
- Littlefair, P. (2011). Site layout Planning for Daylight and Sunlight – A Guide to Good Practice. Hertfordshire: IHS BRE Press, Glossary page viii
- 12 British Standard 8206-2:2008, page 9, paragraph 5.6
- 13 British Standard 8206-2:2008, page 9, paragraph 5.5
- Littlefair, P. (2011). Site layout Planning for Daylight and Sunlight – A Guide to Good Practice. Hertfordshire: IHS BRE Press, page 64, paragraph F8
- 15 Littlefair, P. (2011). Site layout Planning for Daylight and Sunlight – A Guide to Good Practice. Hertfordshire: IHS BRE Press, Glossary page viii
- Littlefair, P. (2011). Site layout Planning for Daylight and Sunlight – A Guide to Good Practice. Hertfordshire: IHS BRE Press, page 17, paragraph 3.2.11
- Littlefair, P. (2011). Site layout Planning for Daylight and Sunlight – A Guide to Good Practice. Hertfordshire: IHS BRE Press, page 16 paragraph 3.2.3 and paragraph 3.2.4
- 18 Littlefair, P. (2011). Site layout Planning for Daylight and Sunlight – A Guide to Good Practice. Hertfordshire: IHS

BRE Press, page 16 paragraph 3.2.3, paragraph 3.2.4 and 3.2.5 and page 17 paragraph 3.2.6

- Littlefair, P. (2011). Site layout Planning for Daylight and Sunlight – A Guide to Good Practice. Hertfordshire: IHS BRE Press, page 18, paragraph 3.3.1
- Littlefair, P. (2011). Site layout Planning for Daylight and Sunlight – A Guide to Good Practice. Hertfordshire: IHS BRE Press, page 20, paragraph 3.3.17
- Littlefair, P. (2011). Site layout Planning for Daylight and Sunlight – A Guide to Good Practice. Hertfordshire: IHS BRE Press, page 7, paragraph 2.2.6
- 22 Littlefair, P. (2011). Site layout Planning for Daylight and Sunlight – A Guide to Good Practice. Hertfordshire: IHS BRE Press, page 16, paragraph 3.1.12
- 23 Littlefair, P. (2011). Site layout Planning for Daylight and Sunlight – A Guide to Good Practice. Hertfordshire: IHS BRE Press, page 5, paragraph 2.1.17 and page 8, paragraph 2.2.11
- Littlefair, P. (2011). Site layout Planning for Daylight and Sunlight – A Guide to Good Practice. Hertfordshire: IHS BRE Press, page 62, paragraph F5
- 25 Littlefair, P. (2011). Site layout Planning for Daylight and Sunlight – A Guide to Good Practice. Hertfordshire: IHS BRE Press, page 11, paragraph 2.3.3
- Littlefair, P. (2011). Site layout Planning for Daylight and Sunlight – A Guide to Good Practice. Hertfordshire: IHS BRE Press, page 11, paragraph 2.3.6
- Littlefair, P. (2011). Site layout Planning for Daylight and Sunlight – A Guide to Good Practice. Hertfordshire: IHS BRE Press, page 11 paragraph 2.3.7

